Chick & Dee-Dee's Lamprey River



Chick & Dee-Dee's Lamprey River Adventure

Written by Suzanne Petersen Illustrated by Denise F. Brown



Chick & Dee-Dee's Lamprey River Adventure ISBN-10: 0-9852639-9-7 ISBN-13: 978-0-9852639-9-7

©2016 Wild and Scenic Lamprey River Advisory Committee. All rights reserved. No part of this book may be reproduced or transmitted in any form, including photocopying or electronic storage retrieval, without written permission from Wild and Scenic Lamprey River Advisory Committee.

Funds for this project were provided by the National Park Service through CFDA:15.594, Lamprey River Wild and Scenic River Assistance, and National Park Service Call To Action Grant #216201, Lamprey PWSR (NH)—Illustrating "Lamprey Through History" Book.

The views and conclusions contained in this document are those of the authors and should not be interpreted as representing the opinions or policies of the U.S. Government. Mention of trade names or commercial products does not constitute their endorsements by the U.S. Government.






For more information about the Lamprey River visit www.lampreyriver.org

Published by www.raccoonstudios.com

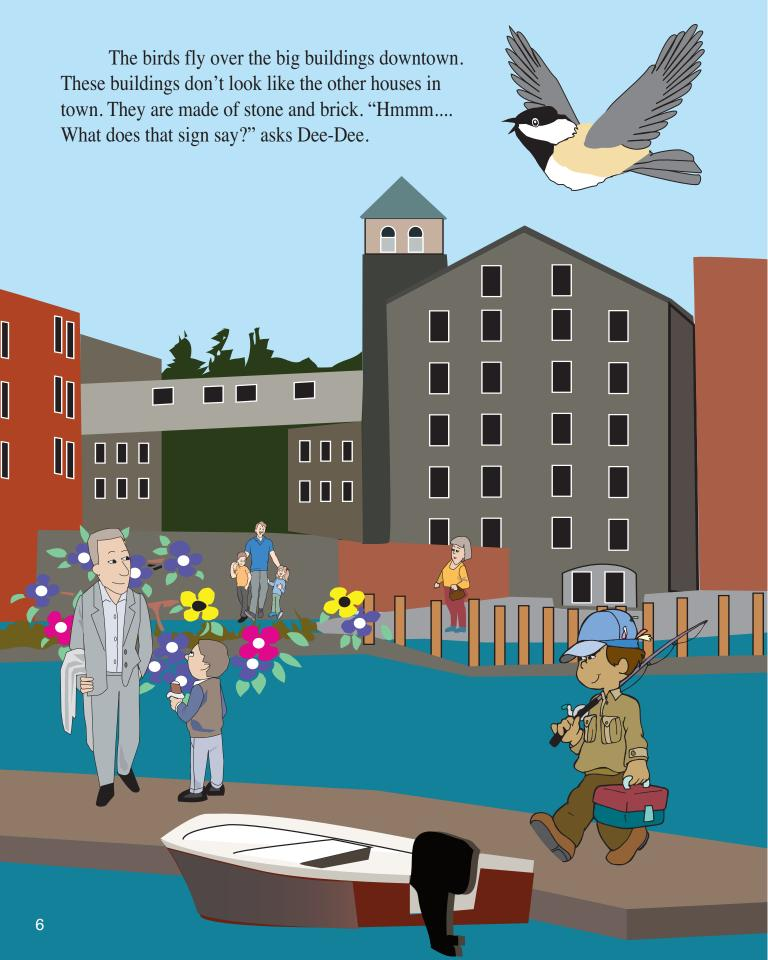
©2016 Wild and Scenic Lamprey River Advisory Committee




They fly up the river toward downtown Newmarket and see the strange fence made of stakes and nets in the water. "Who built that? Why? What does the sign say?" asks Dee-Dee.












Welcome to the Newmarket Historic Mill District

This area was once a busy mill complex where mostly cotton cloth was made. Huge weaving looms and offices were inside the buildings.


Water power from the Lamprey River provided the energy to run the machines. The mills closed in 1923. The mills now house several small businesses and condominiums.







A New Hampshire Fish and Game Officer explains, "**Fish ladders** are designed to help fish get up and over high dams. The river herring swim up the ramps and stop at rest areas along the way. This ladder is different from the stair-like fish ladders that salmon use. Without this ladder, the river herring could not reach their **spawning areas** upstream. The Lamprey River has more river herring than most rivers on the East Coast in North America."

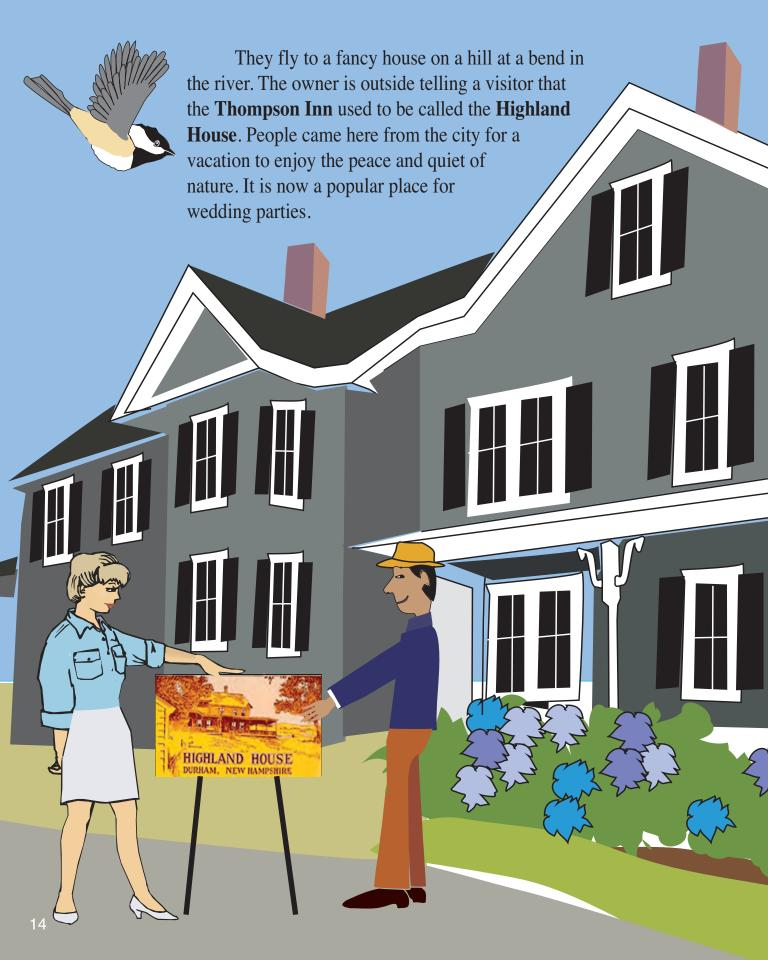





Chick thinks this over and then says, "Even though this part of the river isn't natural, people certainly enjoy boating and fishing here!" Impoundment (see map) 11












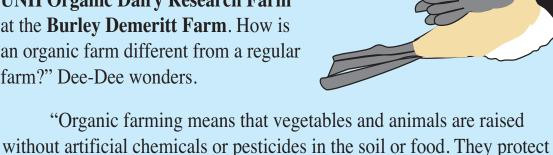







Chick and Dee-Dee continue on their big adventure flying over farms, forests and fields where cows are grazing on lush green grass.

"There's a sign about the **UNH Organic Dairy Research Farm** at the Burley Demeritt Farm. How is an organic farm different from a regular farm?" Dee-Dee wonders.





UNIVERSITY of NEW HAMPSHIRE ORGANIC DAIRY VISITOR INFORMATION


Organic farming means that vegetables and animals are raised without artificial chemicals in the soil or food.


- No pesticides
- No man-made hormones
- No genetically modified food

Organic farms try to protect soil and water from pollution that often happens with normal farming.

SIGN IN ~ BOOTS

People have to put special boots on over their shoes when they visit the farm so they don't bring in any bad germs or bacteria that could make the cows ill.





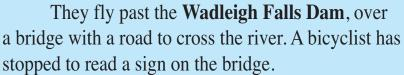
Soon they are on their way again. They come to another dam at **Wadleigh Falls**, but this one looks different. The other dams have water that flows over the top in a smooth sheet. This one has two big broken areas. Each break is called a **breach**.


Dee-Dee notes, "Look at the river herring at the bottom. They are trying, but they just cannot get up those falls!"



A neighbor's dog is enjoying a swim in the cool, calm water out of the main flow of the river. Chick and Dee-Dee tweet to a mallard duck as he paddles peacefully, looking for plants to nibble.





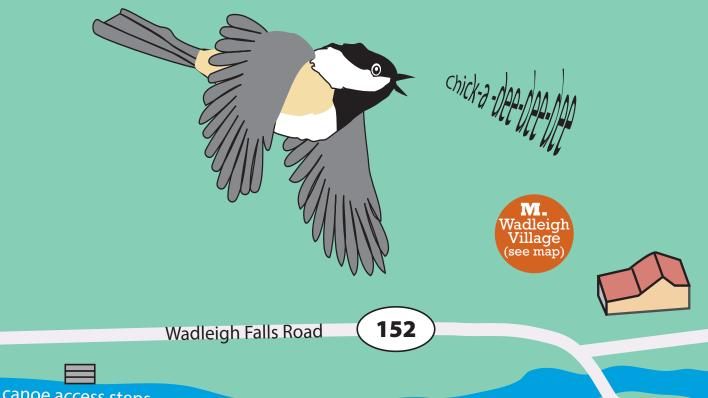


The bicyclist reads the sign aloud, "Very old tools were found here that indicate this area was used 8,000 years ago by native peoples for fishing and gardening.

European settlers moved in. Beginning in 1665 when the first mill was built, **Wadleigh Village** was an active commercial community for almost 300 years. People operated a sawmill to cut local timber, a grist mill to grind local grains, a tannery to process local leather, a leatherboard factory that made shoe soles, and a medicine mill that made use of local herbs. Two stores, a post office, and a hotel were also operated here.

a hotel were also operated here. The activities ended in 1921 when the last mill burned." Native Abenaki people fished and hunted here long ago.

Chick and Dee-Dee fly back around Wadleigh Falls to get a better look. They see blocks of granite scattered around the site. Could these be the remains of the old mills?



canoe access steps

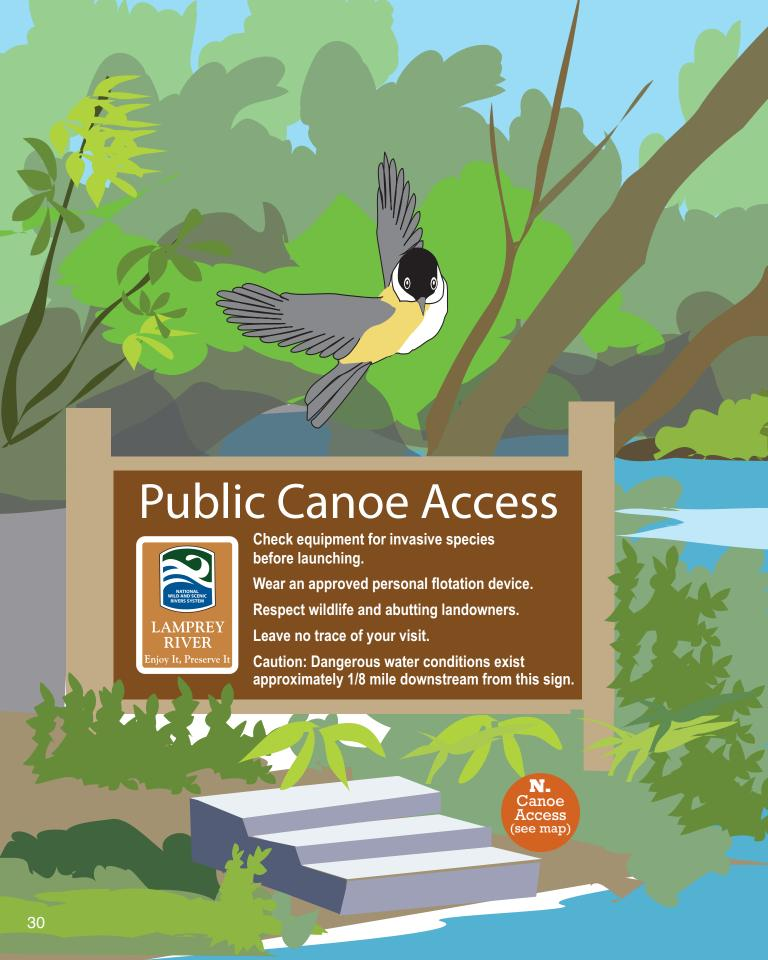
Lamprey River


152

"Today, without the businesses here, this is a quiet part of the river. There are new houses and old houses mixed with farms with horses," says Chick. "The trees have grown back and the river can flow freely through the breach in the dam."

Campground Road







As they fly over forests and busy roadways, they come to a small parking lot near a bridge.

They notice a tunnel that runs under the road and see a **Blanding's turtle** walking out of the tunnel.

"What are you doing in that tunnel?" Dee-Dee asks the turtle.

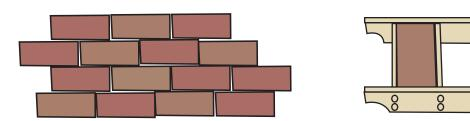
The turtle replies, "Humans built the tunnel so that animals like me wouldn't have to cross the road. If only people would build more of these tunnels!





Chick and Dee-Dee continue on. They fly across Route 125, busy with lots of cars and many businesses. Scary! Soon, they see a big brick building where people are telling stories about the Lamprey River.

One lady says, "**Epping Town Hall** was built with hand-made bricks made of clay dug right here in Epping. Workers put the clay into wooden molds and dried the bricks in the sun. Later, the bricks were put into a wood-fired **kiln** where they hardened. Epping's many **brickyards** supplied bricks that were used in building Faneuil Hall in Boston and several colleges, including the University of New Hampshire."




clay brick making


An old man remembers how ice was harvested from the Lamprey River before refrigerators were invented.

He says, "In the winter when the river was frozen, people brought big saws onto the ice with sleds pulled by horses. Men dragged a heavy circular ice saw to scratch 2-3 inch deep grid pattern onto the ice and then used long hand saws to cut out the blocks of ice."

"The ice was pulled from the river using big metal hooks and loaded onto a horse-drawn sled to be taken back to shore or the ice was floated downstream and loaded directly into the ice house. The ice was covered in sawdust to keep it from melting. All year long, ice men would deliver ice blocks to houses and businesses for use in their kitchen ice boxes. That's how food was kept cold before electric refrigerators."



Dee-Dee laughs at the thought of people and horses out on the frozen river cutting ice. "It must have been fun, as long as they didn't fall in!" Chick thinks.



A couple of hikers have stopped to read the sign.

"Mary Folsom Blair was a popular school teacher in Epping. Her parents owned this property and this is where her ancestors built and operated one of the earliest mills in New Hampshire. Mary loved nature and frequently led her students on long hikes outside. Mary gave this land to the children of Epping so they could always enjoy nature and the river."





"This is a great place for families!" tweets Chick. "Look at the two baseball fields and the cool playground! I also see a path with signs that might explain the remains of the dam and some old buildings. I seem to remember that this is where the big **canoe race** starts each spring.



CHILL J- UPE-dee-dee



Pawtuckaway River (see map)

Chick and Dee-Dee think about "Pawtuckaway"; it's not an English word.

They remember that their parents told stories about people in the area a long time ago who were different from people today. Their word for the river, Pawtuckaway, means "clear shallow river." They didn't drive cars; they didn't even use horses to get around. They walked or used canoes for travel.

They hunted and fished and created small gardens in the woods in the summer. Their world and their way of life were turned upside down when people from across the Atlantic Ocean arrived.











Chick and Dee-Dee decide to rest here for a little while. They think about what they've learned on their flight up the river.

Much has changed over the years. The land was once mostly a big forest where Native Americans hunted and fished. Then settlers came and cleared trees to make room for farms. They built dams and mills to grind the grains they grew and cut the trees for lumber to build their homes.



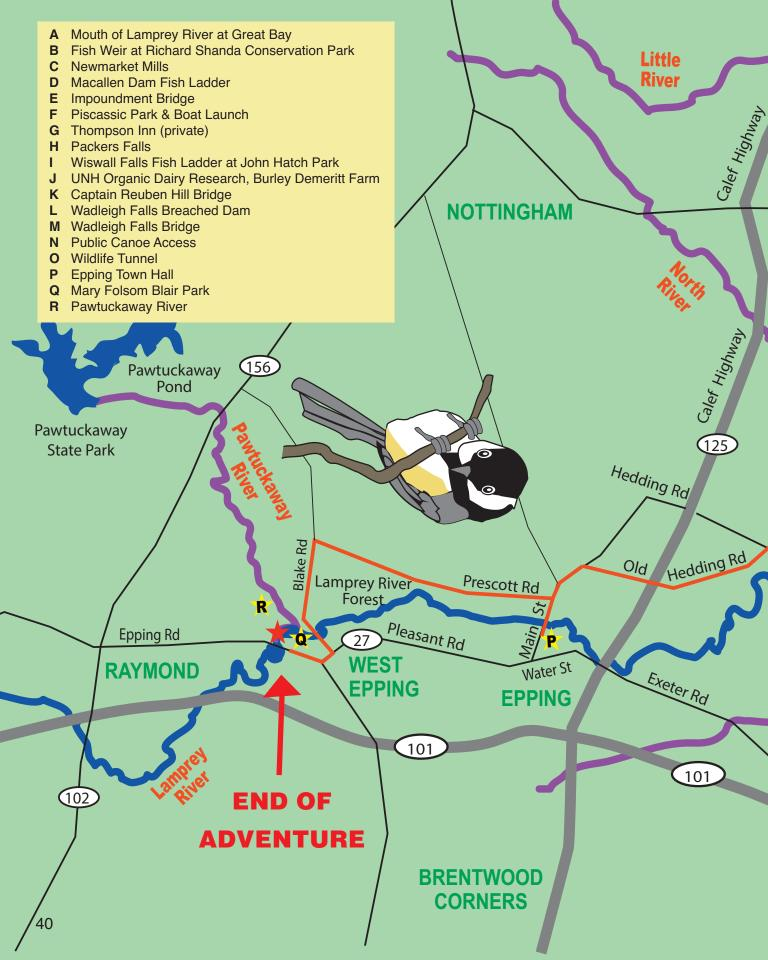
After many years, the mills were no longer needed. The big mills that remain are no longer factories. They are apartments, condominiums, and offices. Some of the old dams have been removed or changed, so that fish can swim up the river again.

After many years of abuse and neglect, the river is now protected and has once again become a great place for fishermen and canoeists to enjoy.

More and more people come to live here and visit. They will continue to use the river and clear the forests.

Chick and Dee-Dee hope people will learn about the Lamprey River and keep it beautiful and clean so many generations after them will enjoy it.









Chick and Dee-Dee had fun exploring the Lamprey River and trying to figure out where the water comes from. They realize that the water that heads into Great Bay from the Lamprey River really comes from the land around the river. Water connects the river to the bay, the land to the river, and the people and animals around and in the river. We're all connected!

The two little birds fly back to their nest at the mouth of the river. They tweet softly to each other, "Goodnight! Chick-a-dee-dee-dee, Sweet dreams! Chick-a-dee-dee-dee."



How you can protect the Lamprey River and yourself when you visit here:

- Check your equipment for invasive species of plants before launching boats, canoes and kayaks.
- Wear an approved personal flotation device if you go in the water.
- Use caution when swimming in the river. Do not swim alone.
- You swim at your own risk. There are no lifeguards along the river.
- Wear sunscreen and insect repellent.
- Respect wildlife and abutting landowners.
- Leave no trace of your visit. Carry out your garbage.
- Take care not to step on or touch poison ivy or poison oak.
- Do not eat any berries or mushrooms if you don't know what they are.
- If you live along the river, do not use pesticides or herbicides on your lawn or in your gardens that could harm the river.
- Carry a cell phone and call 911 if you need assistance.
- Tell your friends and families how to stay safe and protect the river.

"Let's all do our part to keep the river beautiful and clean" for Chick and Dee-Dee and all of their river friends and creatures.


Plan a visit to the places along the river you would like to see!




New words to learn:

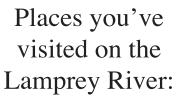
- a fish weir is an obstruction placed in a river to direct the passage of fish.

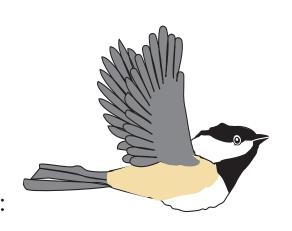
 Nets guide the fish to the ramp-like structure. The fish swim over it into a boxed in holding area. They cannot swim back out over it and are trapped. A weir can trap fish as they swim upstream or eels as they migrate downstream.
- a weaving loom is a machine for weaving alternating threads through a frame to make cloth.
- a dam is a barrier in a river that stops water flow.
- a fish ladder is a structure on or around dams and waterfalls to help fish migrate. They swim and leap up a series of low steps (like a ladder) into the water on the other side. The fish ladders along the Lamprey are designed for river herring and are like handicap ramps.
- a spawning area is where fish lay eggs either on the river bottom or on leaves of an aquatic plant. It is a safe place for eggs to hatch and fry (baby fish) to grow up.
- an impoundment is a reservoir of water formed by damming a river or stream.
- a kiosk is a small structure that displays information.
- a paper mill is a factory that makes paper from wood pulp, old rags, water and other ingredients using a paper machine.
- a sawmill is a facility where logs are cut into lumber. Most old sawmills were water-powered.
- a hydro-electric facility uses a dam to store river water in a reservoir. Water released from the reservoir flows through a turbine, spinning it to activate a generator and produce electricity.



- **organic farming** uses natural pest control and fertilizers. Insects that eat crop-eating insects are encouraged. Soils are kept healthy by adding compost and letting the soil rest every few years. Organic farming is much better for the environment than farming that relies on chemicals.
- a breach in a dam is a break in a part of the dam where the water escapes through.
- an arrowhead is a hand-chiseled tip that is sharpened and put on the end of an arrow for hunting. Early arrowheads were made of stone.
- a personal flotation device (or a PFD) is a life jacket or life preserver to help a person or pet to keep afloat in water.
- a Blanding's turtle is a North American turtle currently on the endangered species list. They are 7"-10" long and have a bright yellow chin and throat. The dark colored shell is speckled with yellow flecks. They live near ponds and clean shallow water. They eat fish, frogs, berries and plant debris and can live to be 80 years old.
- a wildlife tunnel helps animals to safely walk through an overpass or an underpass tunnel or culvert to avoid collisions with vehicles.
- a kiln is an oven used to dry clay into pottery, tiles and bricks.
- a brickyard is a place where bricks are made and stored.
- **Abenaki** translates in English to "people of the dawn" and is a group of Native Americans who live in New England and parts of Canada.
- Pawtuckaway is a Native American word that means "clear shallow river."







About The Lamprey River Watershed

The Lamprey River is a historical and ecological gem that connects fourteen towns of southeastern New Hampshire. It begins in Northwood at Betty Meadows Park and travels 50 miles to Newmarket where it enters Great Bay Estuary. Along its path, it encounters forests, wetlands, old mills, dams, farm land, business districts, and residential development.

The Lamprey is afforded many protections by the NH Rivers Management and Protection Program, the National Wild and Scenic Rivers System, and numerous regulations on all levels of government. Overall, however, the Lamprey's future as a community asset relies on the willingness of individuals and towns along the river to take good care of it.

For those who wish to be actively involved with the protection of the river, the Lamprey River Watershed Association (www.lrwa-nh.org) and the Lamprey Rivers Advisory Committee (www.lampreyriver.org) welcome your participation. The Watershed Association is composed of volunteers from the towns along the Lamprey. The Advisory Committee is composed of volunteers nominated by the fourteen towns of the Lamprey River and appointed by the NH Department of Environmental Services.





About the author:

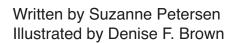
Suzanne Petersen spent her childhood near a very polluted river. Since that time, she has seen how rivers can be healthy and beautiful when people understand them and treat them with respect. To improve that lesson, she has a bachelor's degree in biology and a master's degree in environmental science. She has been involved in environmental education since the late 1980s.

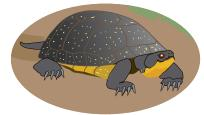
About the illustrator:

Denise F. Brown graduated from the University of New Hampshire. Her advisor was Professor John Hatch. Brown is author and illustrator of children's books and coloring books. She is an accomplished watercolor and acrylic painter, a graphic designer and owner of Ad-cetera Graphics and Raccoon Studios in Portsmouth, NH. Her landscape paintings, architectural renderings, animal drawings, house portraits and computer skills are how she tells stories with her artwork. Denise is also an artist for The Trail of Painted Ponies collectible horse figurines. See more of Denise's art at www.raccoonstudios.com and www.windwildhorse.com.

Chick & Dee-Dee's Lamprey River Adventure







Chick and Dee-Dee live in New Hampshire where the Lamprey River flows into Great Bay. The clear blue sky makes the water sparkle and they start to wonder where all that water comes from. The two little birds decide to go exploring and fly up the river.

They meet a few new friends that day and learn about many places to visit along the river as it meanders through woods, farms, and towns.

This colorfully illustrated story is also an intriguing history lesson of ways people and animals have used the river. It tells us some ways to protect it and keep it beautiful and clean for generations to come. A handy map of Chick and Dee-Dee's adventure is included so you and your family can explore the Lamprey River, too!









