National Register of Historic Places Continuation Sheet

Wiswall Falls Mill Site

Stafford County, New Hampshire

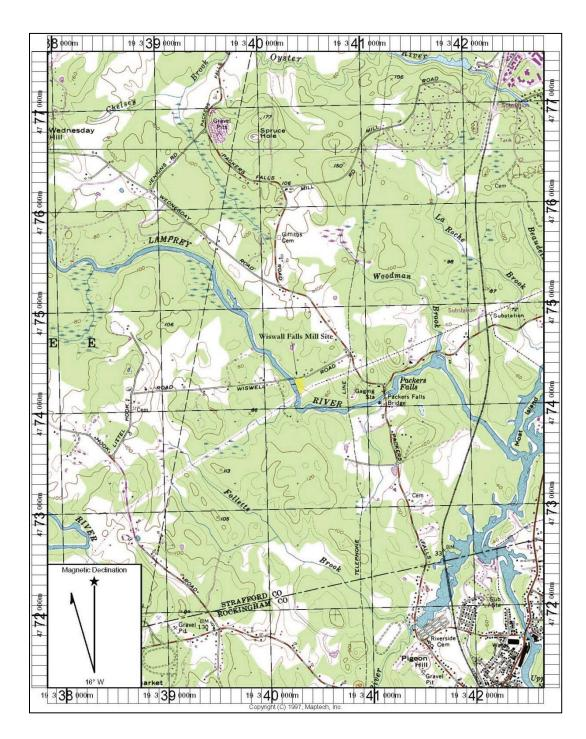
10. Geographical Data

UTM References (cont.)

1 19	1172112.5567	220932.6659	3	19	1172113.1069	220917.6659
Zone	Easting	Northing		Zone	Easting	Northing
2 19	1172280.4941	220933.5610	4	19	1172286.0957	220918.5610
Zone	Easting	Northing		Zone	Easting	Northing

National Register of Historic Places Continuation Sheet

Wiswall Falls Mill Site

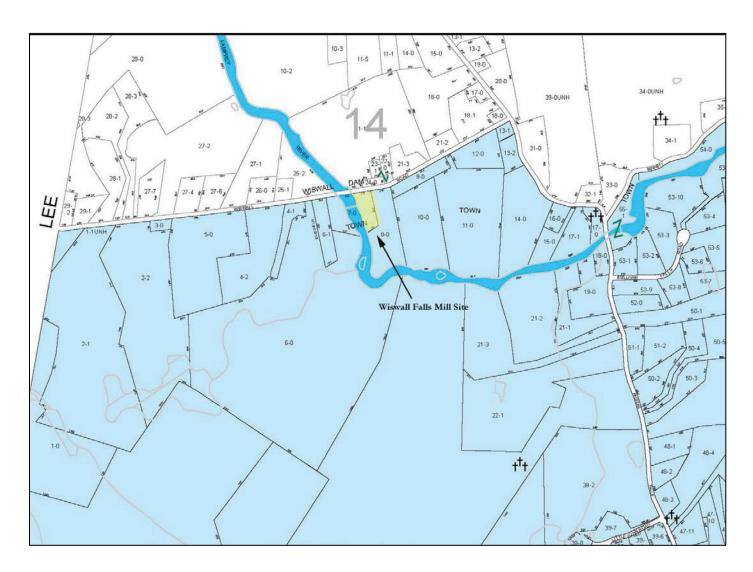


Newmarket, NH, USGS topographic quadrangle, 7.5 minute series.

National Register of Historic Places Continuation Sheet

Wiswall Falls Mill Site


Stafford County, New Hampshire



Town of Durham Assessor's Map 17.

National Register of Historic Places Continuation Sheet

Wiswall Falls Mill Site



Photograph of Thomas H. Wiswall (Stackpole 1994).

National Register of Historic Places Continuation Sheet

Wiswall Falls Mill Site

Stafford County, New Hampshire




1857 auction advertisement for the Wiggin mill complex as posted in the Dover Enquirer.

National Register of Historic Places Continuation Sheet

Wiswall Falls Mill Site

Stafford County, New Hampshire




Photograph of the T.H. Wiswall & Company mill complex east of the power canal looking south, ca. 1880.

National Register of Historic Places Continuation Sheet

Wiswall Falls Mill Site

Stafford County, New Hampshire



Photograph of the Wiggin sawmill and 1868 crib dam looking downstream, ca. 1883–1896.

National Register of Historic Places Continuation Sheet

Wiswall Falls Mill Site

Stafford County, New Hampshire

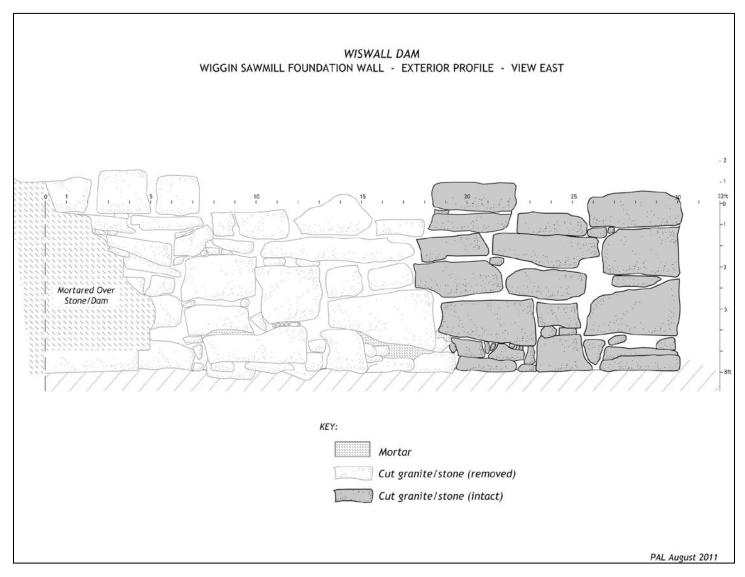


Undated photograph of the Wiggin sawmill, view southeast (Thompson 1900).

National Register of Historic Places Continuation Sheet

Wiswall Falls Mill Site

Stafford County, New Hampshire



Profile drawing of the Wiggin sawmill foundation showing those portions removed and those left intact as part of the 2011 fish passage construction project.

National Register of Historic Places Continuation Sheet

Wiswall Falls Mill Site

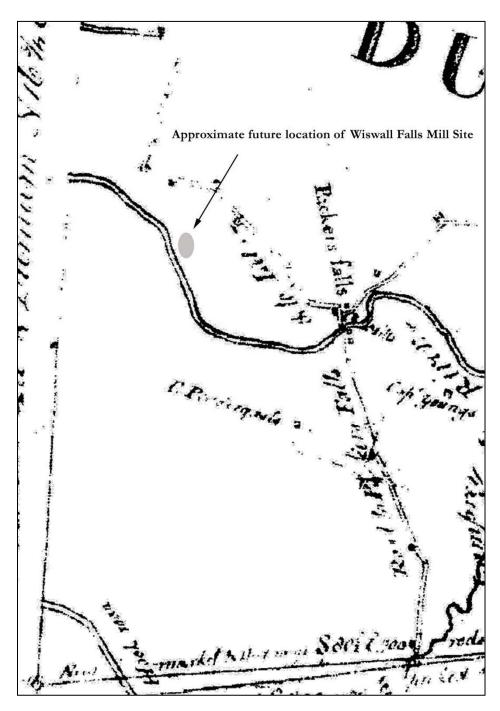
Stafford County, New Hampshire



Top view of the drive shaft recovered from the Lamprey River during the 2011 fish passage construction project.

National Register of Historic Places Continuation Sheet

Wiswall Falls Mill Site



1805 map of Durham (Smith 1805)

National Register of Historic Places Continuation Sheet

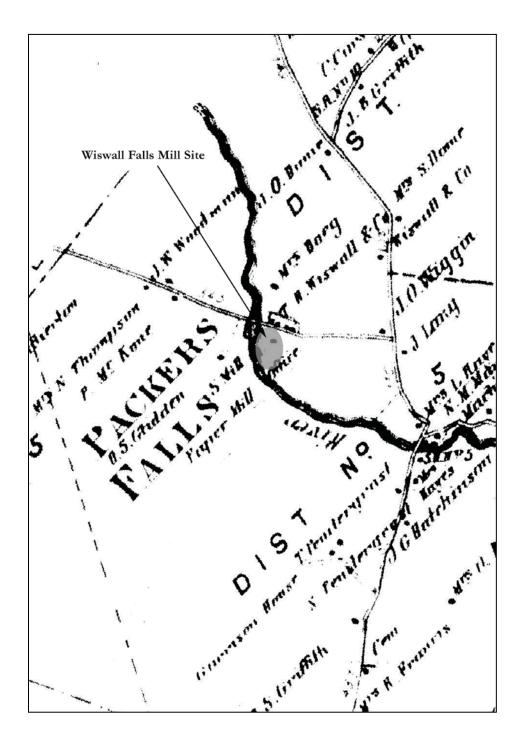
Wiswall Falls Mill Site

Capt.E.Griffith Wiswall Falls Mill Site 1. 0. bis 10 Mrs. J J Kheste lev I.E.Durgen J.Bennet adden Dares O.Wiggin SLong Woodman EParson Miggun SThompson therion Plan Man athe JW Dogu Wiggin S Pendergast E Parker SH B. Do Mrs L.Ha D Stevens E.Pendergast. S& K.Wiggin Daniel .A H. Evens J.Young S.Pendenste S.B.Tufts R.W. Prancis Wiggin J.61 D.Davis J.Chay Win J T.J. Haynes SW. Tash oung 6 Tuttle J.Stull. furning Shop

1857 map of Durham (Chace 1857).

National Register of Historic Places Continuation Sheet

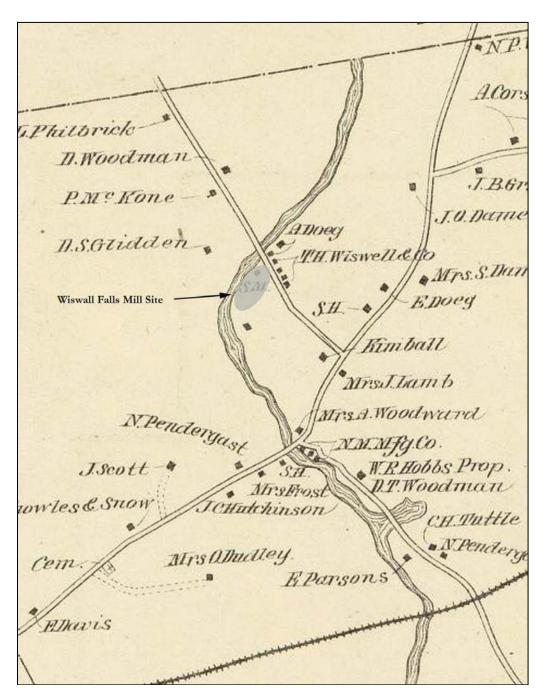
Wiswall Falls Mill Site



1871 map of Durham (Sanford & Everts 1871).

National Register of Historic Places Continuation Sheet

Wiswall Falls Mill Site

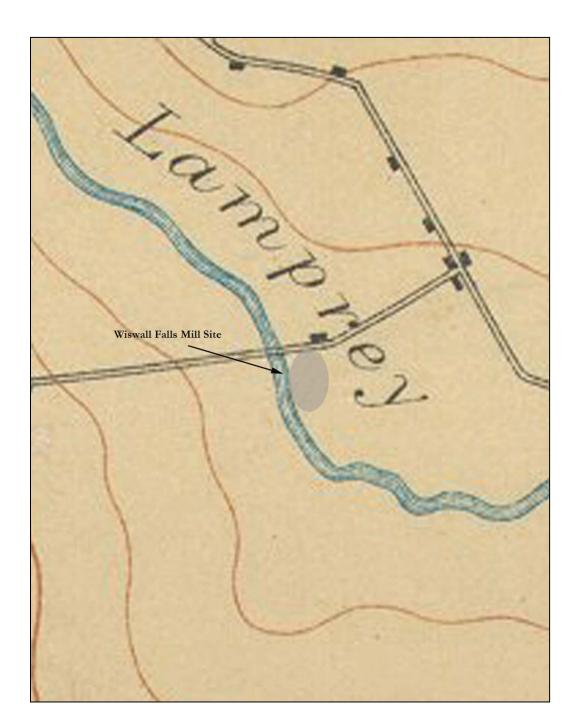


1892 map of Durham (Hurd 1892).

National Register of Historic Places Continuation Sheet

Wiswall Falls Mill Site

Stafford County, New Hampshire

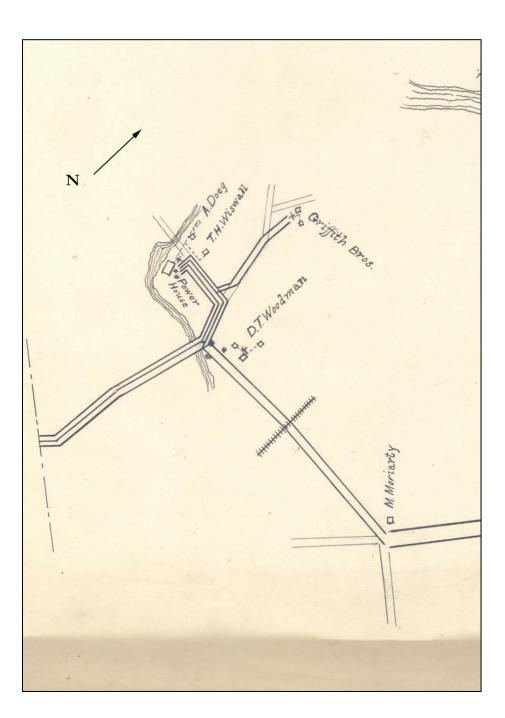


1893 Dover, NH, USGS topographic quadrangle, 15 minute series (University of New Hampshire Library Digital Collections Initiative 2012).

National Register of Historic Places Continuation Sheet

Wiswall Falls Mill Site

Stafford County, New Hampshire



1912 Newmarket Electric Company map showing the hydroelectric power plan and new concrete dam and head gate in the location of the former Wiswall Mill complex (Durham Historic Association 2011).